Employment Survey 2016

Other Areas (PCC Planning Area)





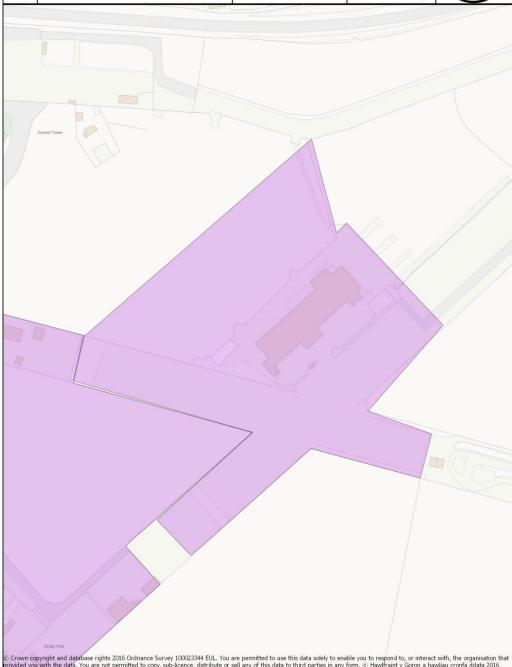
Carew Airfield - EMP 000 LDP 01

Map produced on: 21 October 2016

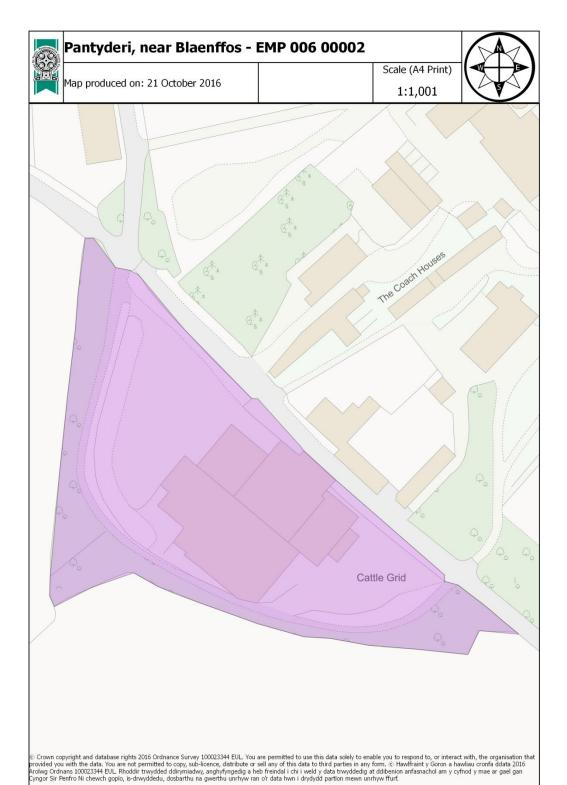
Scale (A4 Print)

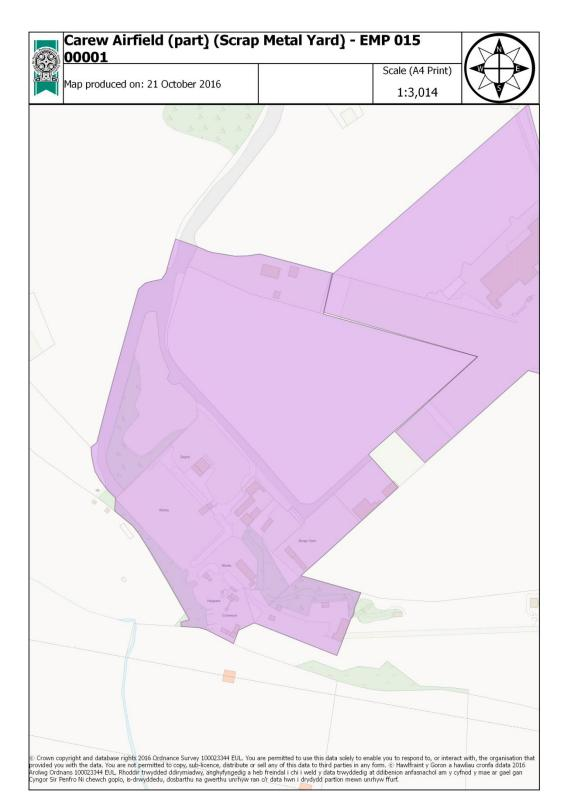
1:2,594

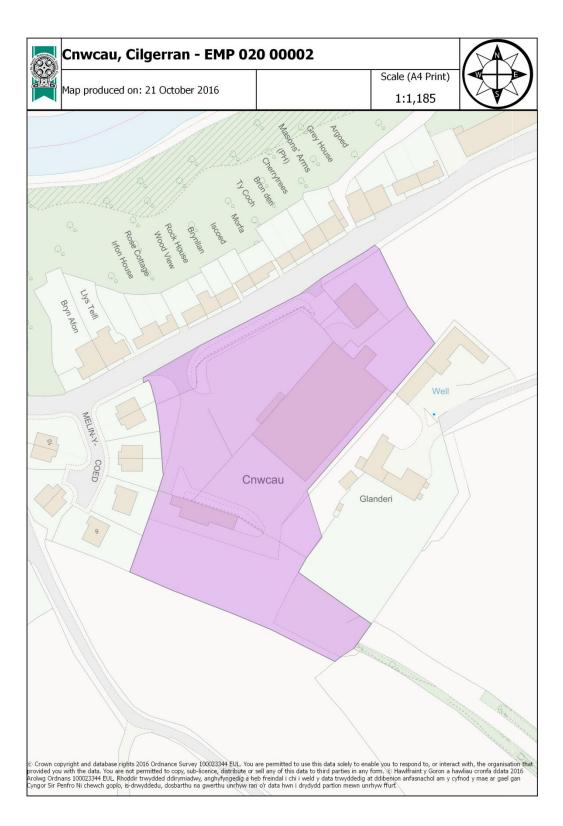




e. Crown copyright and database rights 2016 Ordnance Survey 100023344 EUL. You are permitted to use this data solely to enable you to respond to, or interact with, the organisation that provided you with the data. You are not permitted to copy, sub-licence, distribute or sell any of this data to third parties in any form. © Hawlfraint y Goron a hawliau cronfa ddata 2016 Arolwg Ordnans 100023344 EUL. Rhoddir trwydded ddirymiadwy, anglyfyngedig a heb freindal i chi i weld y ddat trwyddedig at ddibenion anfasnachol am y cyfnod y mae ar gael gan Cyngor Sir Pentro VII chewch gopio, is-drwyddedu, dosbarthu na gwerthu unrhyw ran o'r data hwn i drydydd partion mewn unrhyw ffurf.







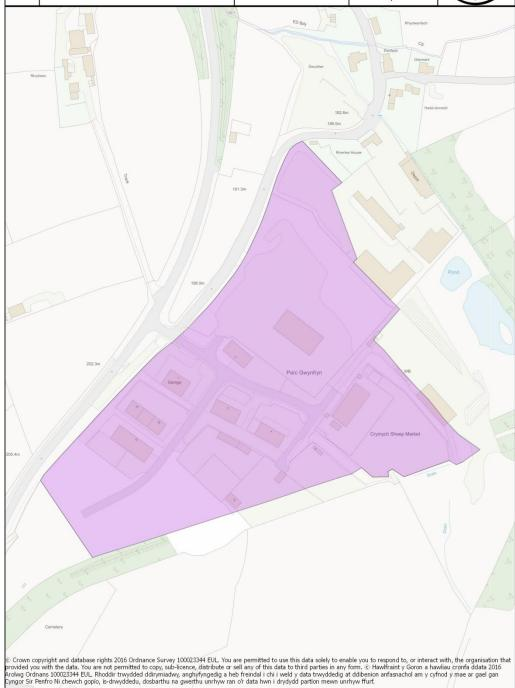


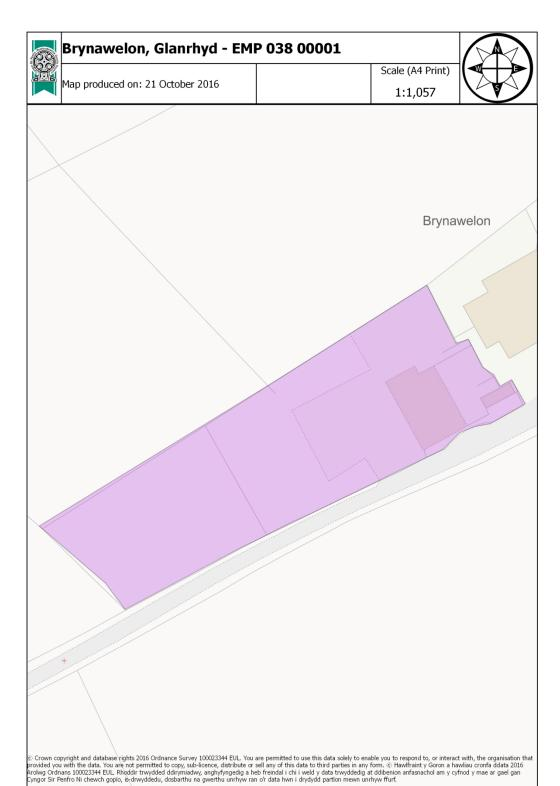
Crymych - adjacent to Riverlea / opposite Llygad-yr-Haul (Parc Gwynfryn) - EMP 030 00001

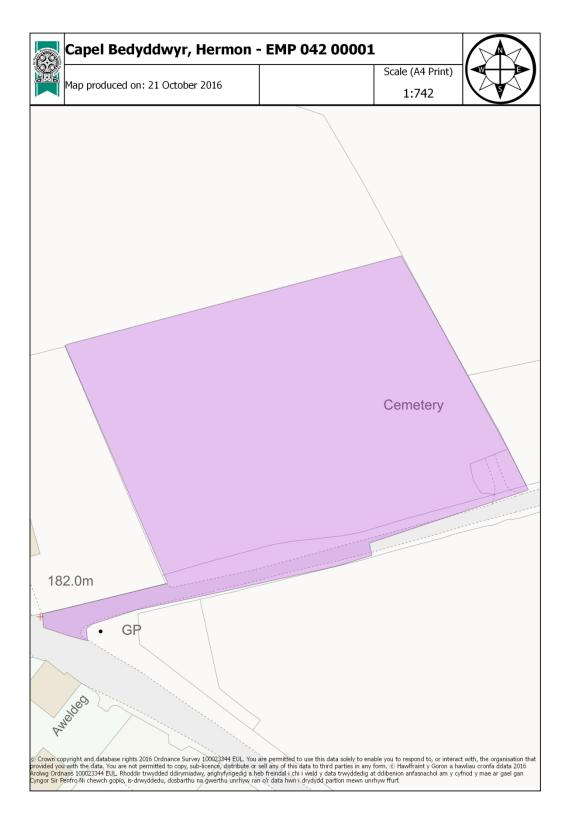
Map produced on: 21 October 2016

Scale (A4 Print) 1:2,529

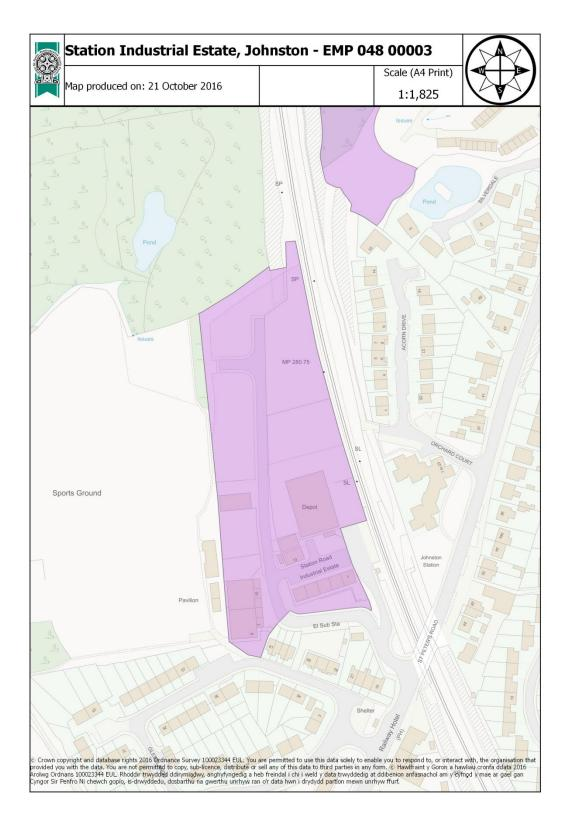


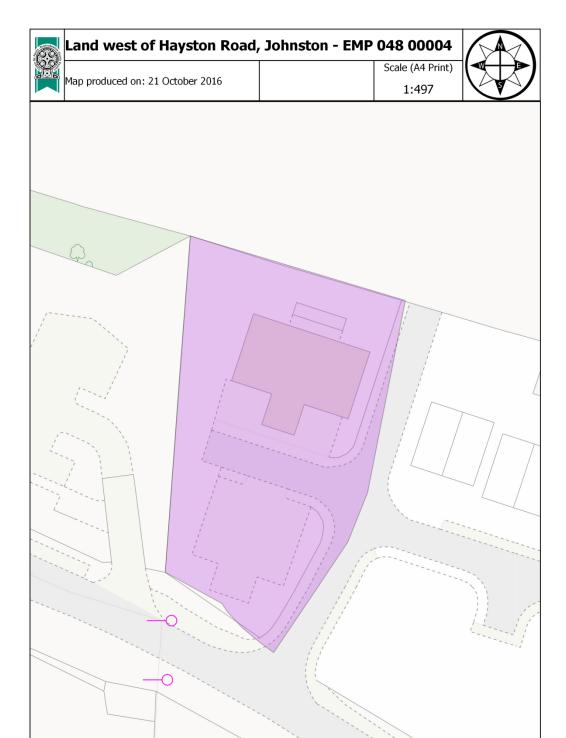




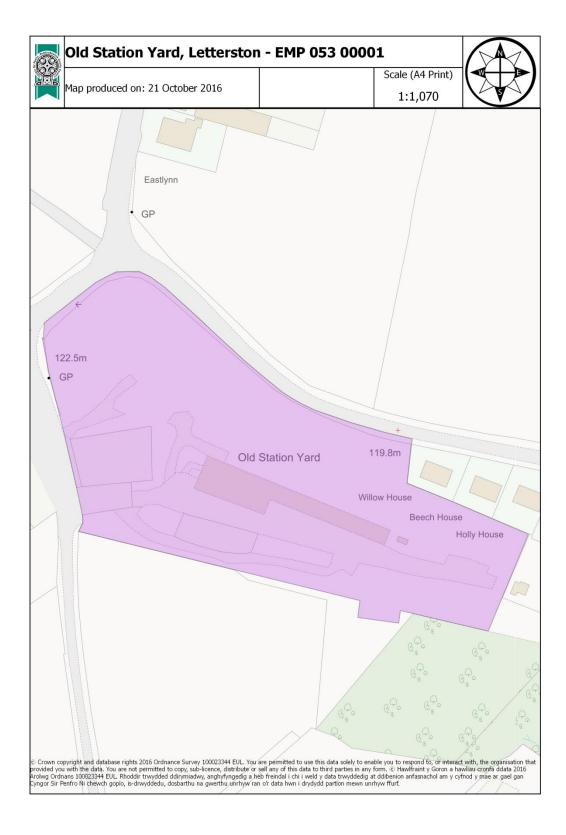


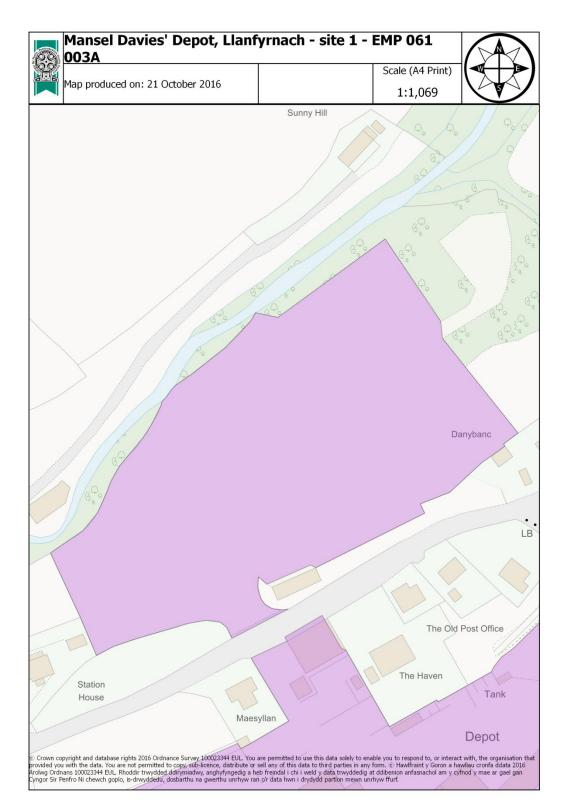


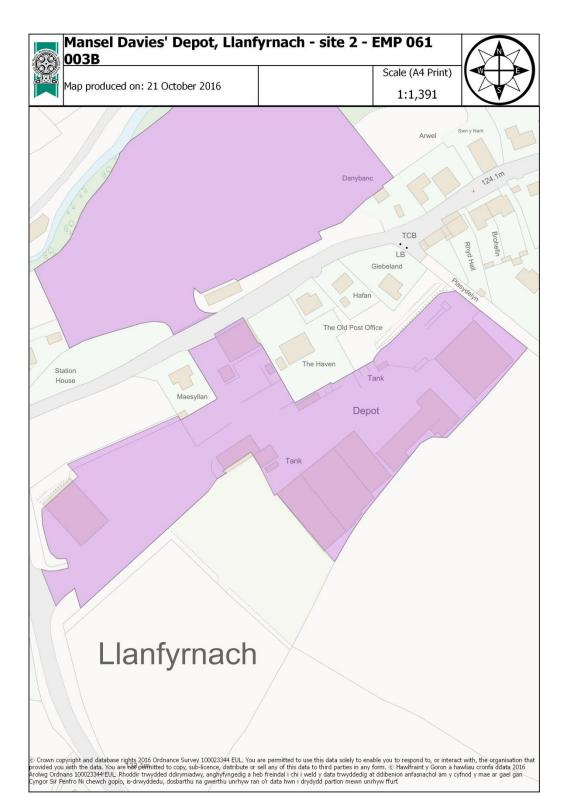




© Crown copyright and database rights 2016 Ordnance Survey 100023344 EUL. You are permitted to use this data solely to enable you to respond to, or interact with, the organisation that provided you with the data. You are not permitted to copy, sub-licence, distribute or sell any of this data to third parties in any form. © Hawlfraint y Goron a hawliau cronfa ddata 2016 Arolwg Ordnans 100023344 EUL. Rhoddir trwydded ddirymiadwy, anghyfyngedig a heb freindal i chi i weld y data trwyddedig at ddibenion anfasnachol am y cyfnod y mae ar gael gan Cyngor Sir Penfro Ni chewch gopio, is-drwyddedu, dosbarthu na gwerthu unrhyw ran o'r data hwn i dhydydd partion mewn unrhyw ffurf.

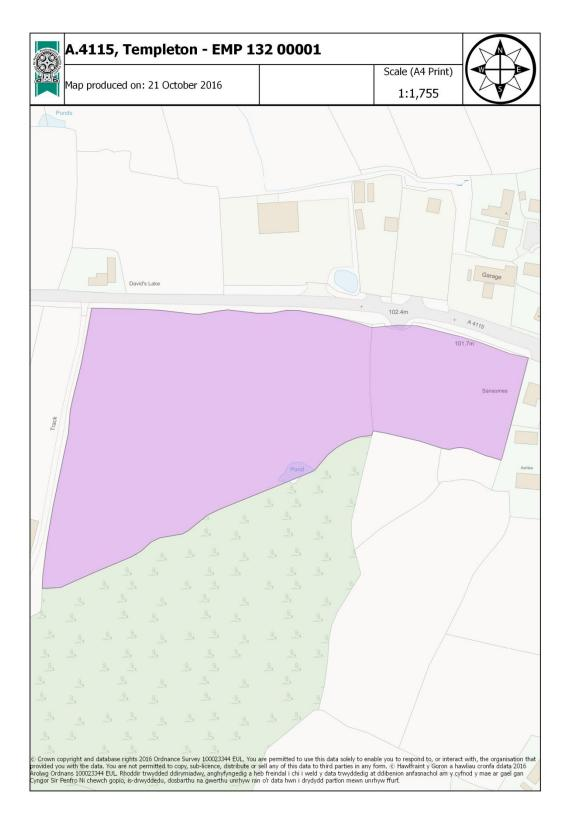


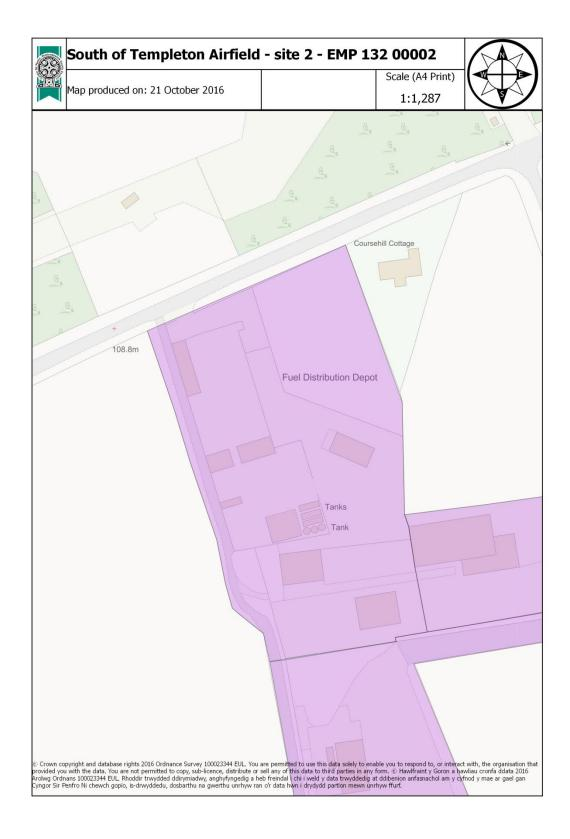


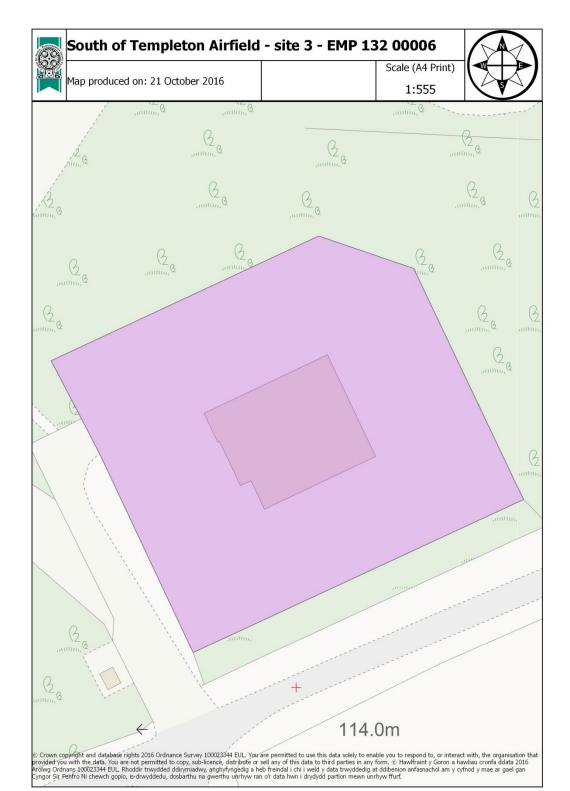


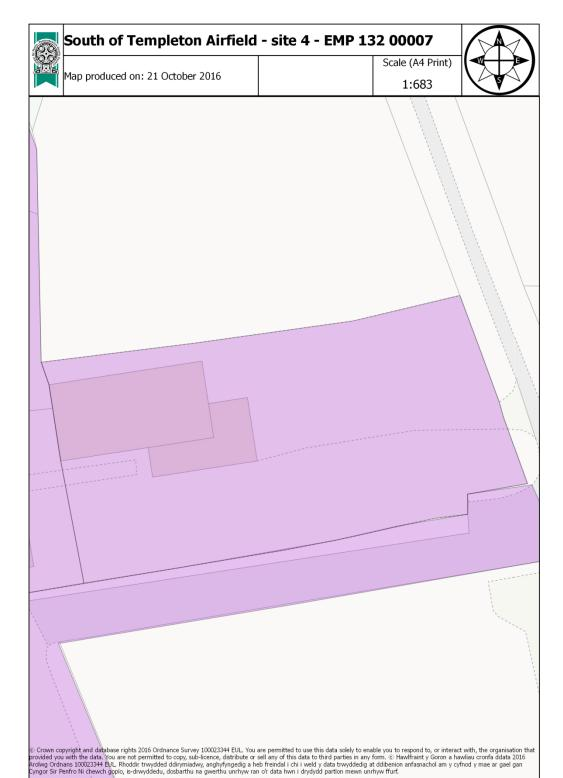














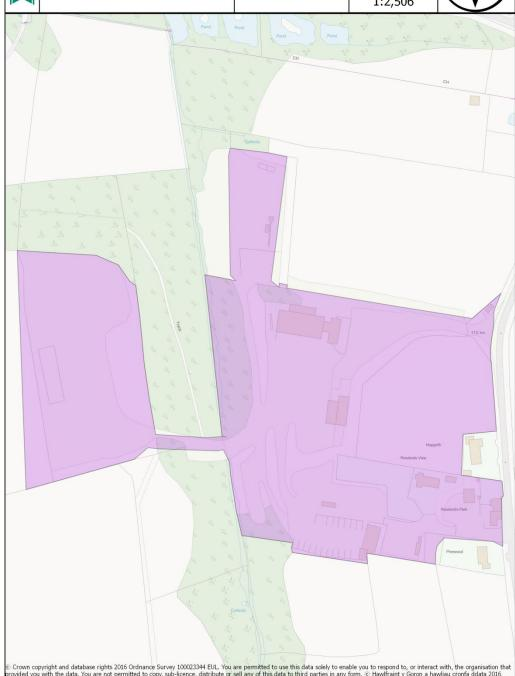
Rowlands Park, Templeton - EMP 132 00008

Map produced on: 21 October 2016

Scale (A4 Print)

1:2,506





© Crown copyright and database rights 2016 Ordnance Survey 100023344 EUL. You are permitted to use this data solely to enable you to respond to, or interact with, the organisation that provided you with the data. You are not permitted to copy, sub-licence, distribute or sell any of this data to third parties in any form. © Hawffraint y Goron a hawliau cronfa ddata 2016 Arolwg Ordnans 10002344 EUL. Rhoddir trwydded ddirymiadwy, anghyfyngedig a heb freindal i chi i weld y data trwyddedig at ddibenion anfasnachol am y cyfnod y mae ar gael gan Cyngor Sir Penfro Nichewch, agoic is drwyddedu, dosbarthu na gwerthu unrhyw ran o'r data hwn i drydydd partion mewn unrhyw ffurf.

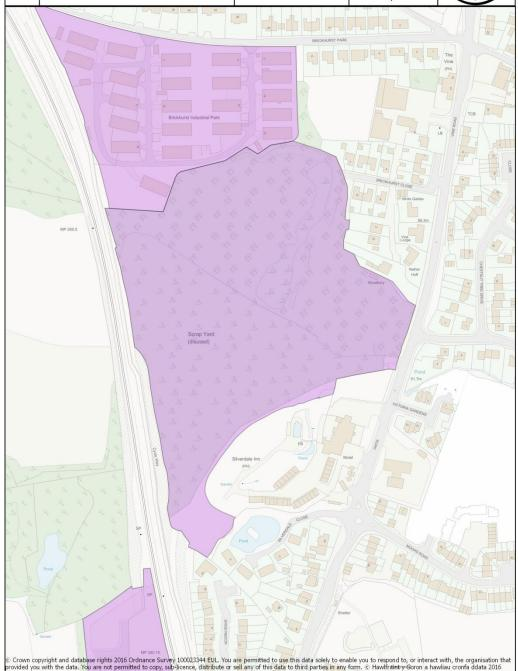


Johnston - Arnold's Yard - EMP MXU 048 01

Map produced on: 21 October 2016

Scale (A4 Print) 1:2,614





© Crown copyright and database rights 2016 Ordnance Survey 100023344 EUL. You are permitted to use this data solely to enable you to respond to, or interact with, the organisation that provided you with the data. You are not permitted to copy, sub-licence, distribute or sell any of this data to third parties in any form. © Hawlfrährty-Goron a hawliau cronfa ddata 2016 Arolwg Ordnan 100023344 EUL. Rhoddir travdeded ddipminddwy, anghwfyngoedig a heb friendal ich i weld y data trwyddedig at ddibenion anfasnachol am y cyfnod y mae ar gael gan Cyngor Sir Penfro Ni chewch gopio, is-drwyddedu, dosbarthu ne gwerthu unrhyw ran o'r data hwn i drydydd partion mewn unrhyw ffurf.