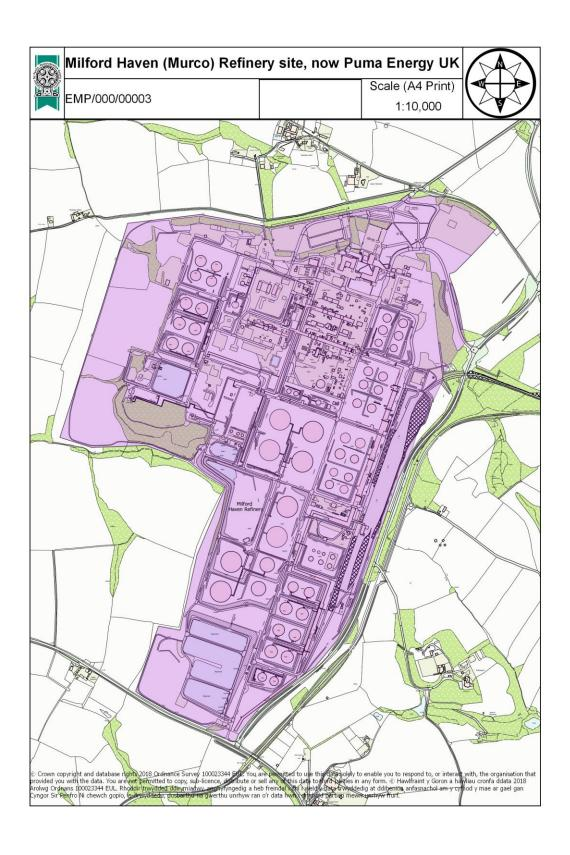
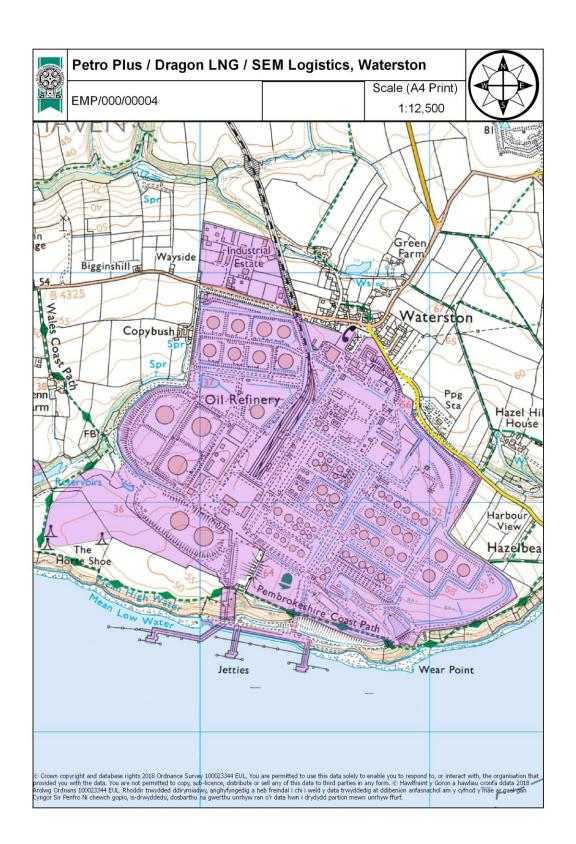
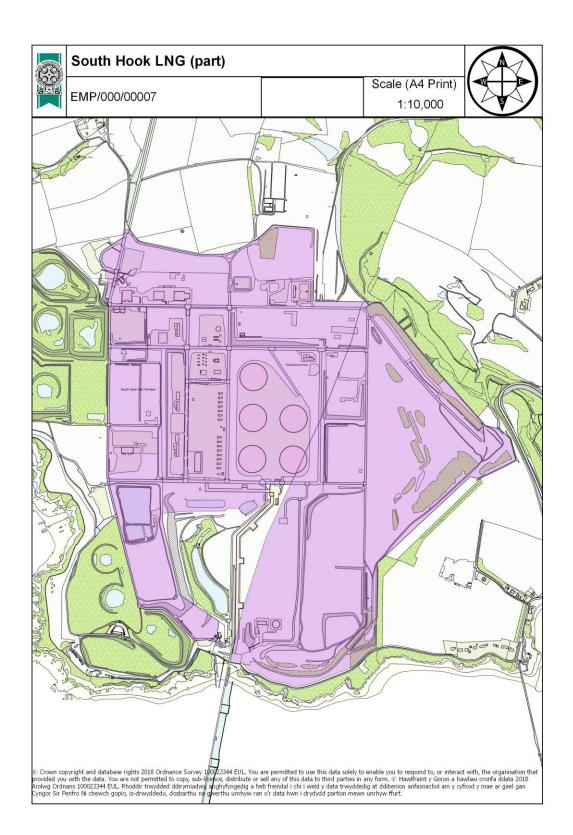
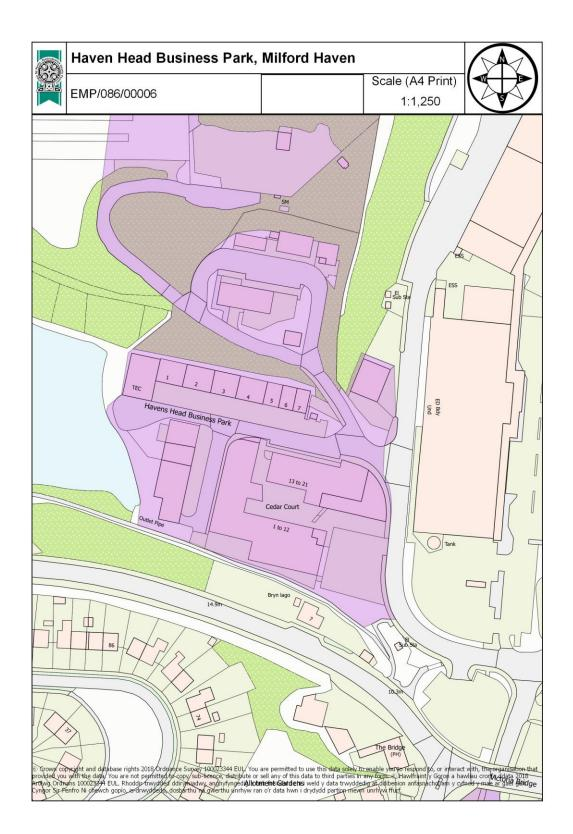
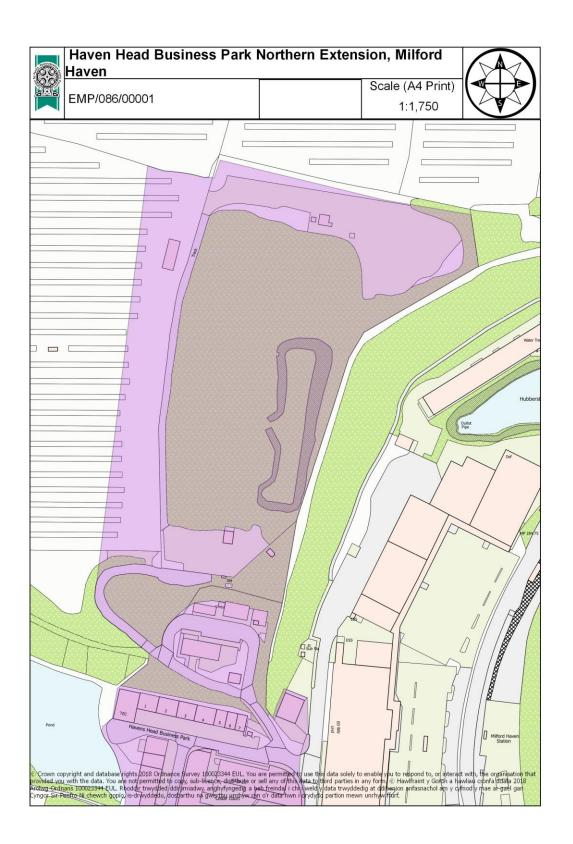
## Milford Haven and Waterston Area

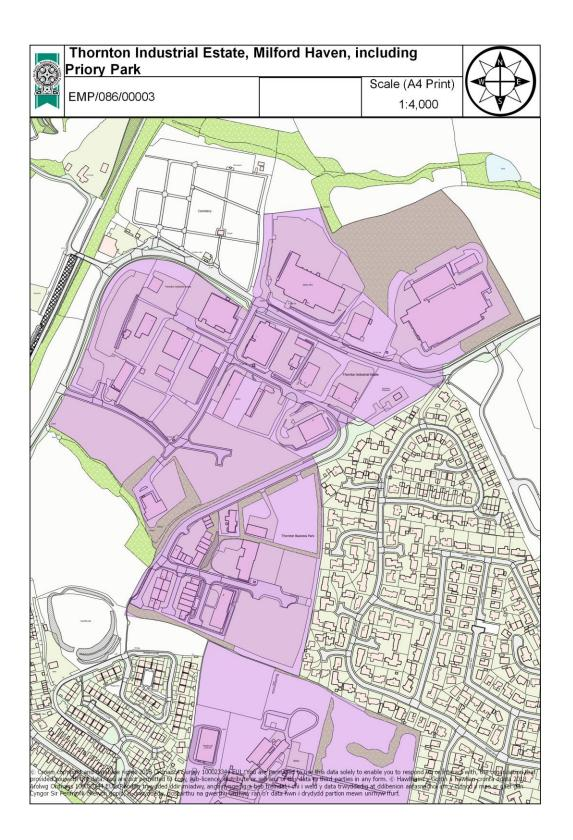


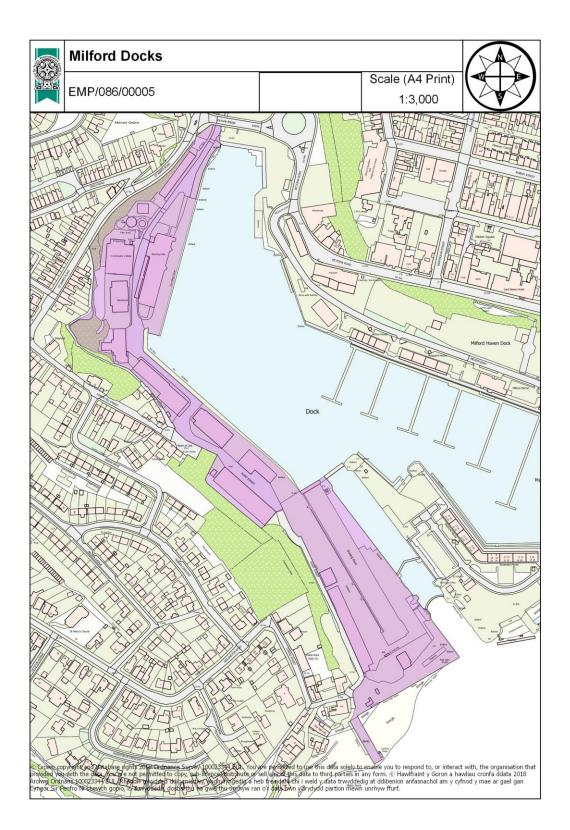












50	Adjacent to Marble Hall Road, Milford Haven		
	EMP/086/LDP/01	Scale (A4 P 1:2,500	
65 000	NOMITICES OF THE PARTY OF THE P		
		VICAS VICAS	
Toron success			
© Grown co provided you grollwg Ordn Cyngor Sir P	pyright and darlabase rights 2018 Ordnance Survey 10025354-EUL (ou with the data. You are not permitted to boby, sub-licency beginning and 10002344 EUL. Rhoddir trwydded ddirinniadwy, apdinystydedia'r huenfro M' chewch gopio, is-drwyddedu, dosbarthia ha gwerthu bunnyw ca	are parmitted to use this data solely to enable you to reserved all several particularly of this data to this parties in any copy, or Havillading, or Mandaland, or Mandal	on interact with, the organisation that is on a manufacture of the control of the





